







Sviluppo Sostenibile: tutela della biodiversità e dell'ambiente, qualità della vita

RAISING AWARENESS ABOUT HISTORIC AGRARIAN LANDSCAPE: A THIRTY-YEAR EXPERIENCE OF TICINO PARK.

Paola Branduini, Politecnico of Milan

With the collaboration of Fabio Carnelli, Polimi and Milano Bicocca Michele Bove, Francesco Magna, Francesca Trotti, Parco Lombardo Valle del Ticino

Participatory approaches for territorial cohesion Granada, 26 November 2019



THE LANDSCAPE SYSTEM OF THE VALLEY CLIFF SISTEMA DI PAESAGGIO DELLA SCARPATA VALLIVA The landscape elements and their functional, sensorial, just and present, relationships elementi del paesaggio e le relazioni fuzzionali, percentive, storiche e presenti, che li legano Silan torquisian fairq Pfact & salisie grisi Droggi c fivereri Part di affiremento Contract large la reggia, Date in Name of Continuous Un tempo solitest nes gali per una rimerca, sono - Phocheggiano i nampi I said the doll detail reported de della Nido. oue del'altreneasioni del colchise), esprone Pandamenta Inded a in cacina, verticano da plouf, eight. I'm lick erawa terptagati pati glardini delle cuette per sun and because histories delle rogge, seno riparo per constrain solutioness. per macrosser cannot, come primares, clagos per la reachings on on measure f. fundam, egy mes-solvest seized, sorth elsseni. facilitari da enile cubi. Dancelo y Inaglia, Tochl.com geld, "rewisted" alla vise in è pleto racipo i la seria per emi di manantoni granti. species, efficience la luce, le family literaporation bromer of latitude Steel estate excertende exceptión. college presentation, foreigner In result is at resent I book amonda ho paro. Day set slong the fields. diagrams a valle della In temporar also records. Agreed to and perhaps serve e chiuse Marie milk Nel reconsistent per III beco-They were built along the but'ly rultimand in a garden ora fields and mandre following the transposition common silventare girile. disease. OT MY DIS YOUR, THEN and they offer places for otends, belond to trobe Ster Sold William and emillarity of preby self-occumpator, indusfrom two the promise or . Greated and two and for for an inches of one compagnifical amenda, brain and marrie Chart trees alreaded in the Necks plander at willow riganol. In numerous, here occopy, helped by rahas - grinding streats or olive-"record" our recorded by creal gladroun for the motion banks. When flooded life defended Juplic to governing ar train to the personal. They prom or rela harrows: Only were considered to make or ground downly the cliff. Has no self to use. balons, while realizery trees. clear a larger square and the easiling to spring their shand steen. when the light, in access "married" in the grapestics. the becommend green, on a natural ordy, that the while for she harrest, 15 ectorist, they become yellow. Sanglis Grands Couls Silling Description of Lieflytin Empore & soline e mene of a part sha, nortot al picite della scorpara Complete state a come ofmas o semigents, range promulgiona le specie tyrotile. retida monarcal addici per la gual palice ele-ennou. rendesco, fullymento, lo-Specializated Services recoggio. la tracfermatione It is compared by existing der producti agricols. and any or the appearance. Americal of the Improphiling sports. the referenced ables, pre-Comprised of rary buildings grapped served dead in halfs to the hear of the other half-open roumback, shop are out the epidebia. Cóndic delle pianure pend best private and agricultural products Torser Photo Inst Harry ... Simple softion Particular past indiff. disegnati da son fizia nose A consinue du dissarra response sommer delle sonne Freed over Desparationers ri da formanili e da canali antificiali, eeno usat ger Montile Appealed on their techniques. brigate beautif e mouves le dense by a dates reproofs rains del malter. of channels that in wines are New York bind their sense that be school property water. perings and employed charged are used for triggers fields and LE ROGGE DELLA VALLE MAIN CANALS PATHS alterestane (multa). impose the milk. irrigane i campi di mais e di riso, water the core and rice fields,

not the regulesce and the reaction meadows

bagracco i prazi e le rearcite

The marcita water meadows landscape system in the Ticino valley

Marcita landscape values

The second secon


Mentre nella parte settentrionale d'Europa, noi non riusciamo al nostro scopo che usando di radici e di bevande stimolanti, e tutto questo con grande spesa, i Lombardi l'ottengono senza fatica e meglio di noi con i loro prati a Marcita Burger - 1843














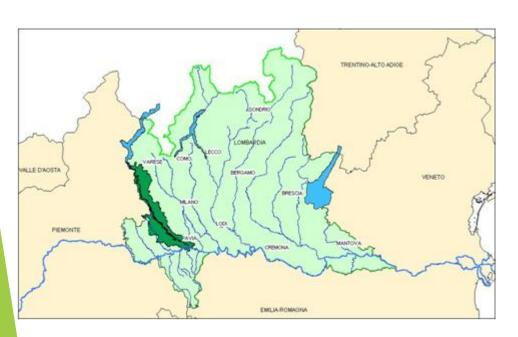








Ticino Park's role in favor of traditional agricultural landscape



- Established by Regional Park from Regional Law n. 86 of 1983,
- since the end of the 1990s: actions for the protection of marcita meadows and for the protection of the historical landscape of meadows.
- The Territorial Coordination Plans (PTC) and related specific regulations have recognized its value and uniqueness
- Agri-environmental Measures allowed the Park to adopt innovative measures to protect lawns, hedges and rows with European contributions: in the first three years the park has offered free technical assistance to farms interested in joining the Reg. Cee 2078 (District Projects Parco Ticino 1995-1998). The action continued in the following years, alongside the OOPPs, with all the RDP programs that followed (2000-2006, 2007-2013, 2014-2020).

Conflict, problematic, threats

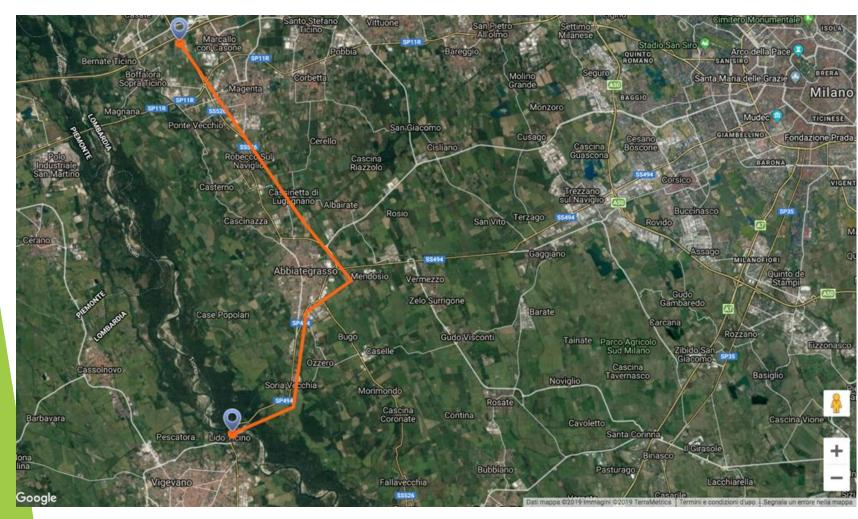
Main problems in the water management and the preservation of the historical landscape are due to the changes in:

- feeding animals (from fresh grass to UNIFEED),
- crops cultivation (from meadows to corn field and rice),
- irrigation system (from surface run-off to drop irrigation, not suitable for a plain with such a great availability of water),
- Irrigation time (lack of winter irrigation, historically based).

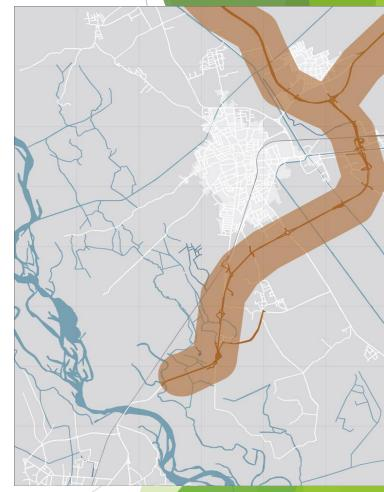




The highway project




The project of the highway starts from the city of Vigevano and goes on the west side of Milan to connect Malpensa Airport



Fields affected by the project - a direct impact on 128 ha, a broad impact on 1000 ha of valuable rural lands

HISTORY OF THE PROJECT

In the 90s with the great expansion of the airport of Malpensa there was the willing to connect better the city of Milan and its surroundings



Objectives and challenges



DEFENDING, PROTECTING AND ENHANCING THE QUALITY OF AGRARIAN LANDSCAPE



SUPPORTING AND FUNDING FARMERS WITH ENVIRONMENTAL INTERVENTIONS



RAISING AWARENESS OF FARMERS AND CITIZEN ABOUT THE VALUE OF AGRARIAN LANDSCAPE.

Tools



To primary schools: in class lesson, plus a landscape survey (Life Biosource EU project) (30 schools and 232 classes, about 5400 students);



To university international students: digging workshop (around 100 students in two years)



To farmers: course for water manager (camparo) (Life Biosorce EU project) (about 15 farmers);



To local population and: and travelling conferences in Lombardy and Piemont regions (16 conferences, with 30-50 people per conference); "discovery walks" trough landscape (50 people)



To enterprises: off-site team building workshop (bike tour and digging activities) (20 people)



To tourist: itinerary map and videos played at national and international film festivals (5 festivals)





Primary schools

University students











Local population


- ✓ travelling exhibition about "marcite meadows landscapes"
- cycle itinerary with on-site signal and panels about marcite landscape (Lombardy Region, Agriculture Dep.)
- ✓ online and paper map
- ✓ brochure (Italian and English)
- ✓ 4 short videos and one long video about key topic (history, food products, environment, people)

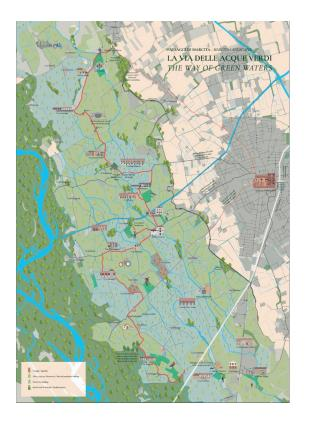


Association









Tourists

Local communities' role



Local primary school pupils had an active role in small workshop.



Farmers have been **actively** involved in digging activities.



Citizens had mainly a **passive** role, listening to the conference (possibly discussing), reading the exhibition and watching the videos.



TICINO CASE STUDY: ACTORS' MAP

Regional Institutions

- Region Lombardy
- Milan Metropolitan City
- Ticino Park

Legambiente

No Highway Movement

National Stakeholders

participation?

Local Institutions

Local Stakeholders

Farmers' Association

Museum of Agriculture

Farmers The public

Local experts

How rural landscape and Marcite Water Meadows are

considered in heritage-making processes? What kind of

Env. Lawyer

- Municipality of Abbiategrasso (MI)
- Proloco Abbiategrasso
- Young People's Council Abbiategrasso
- Municipality of Albairate (MI)

The conflicting role of marcita meadow





Regional Institutions

A potential future model for sustainable circular economy for the town (within a climate change perspective)
A unique internationally acknowledged value to be preserved for its ecosystemic continuity



A conflict between the shame of a rural past and the advantages of a high quality of life

National Stakeholders





- ✓ A relics of the past, a Medieval remnant
- ✓ Part of a past identity, an "old tradition", with an historical and cultural value (not productive)



- Tool for building a sustainable future
- ✓ Something disappeared, linked to an historical personal

Marcita meadow as heritage is important for the identity of the place (made of hard rural work), to make future generations understand certain values: the value of WATER.



The public

memory

Achieved Results

- A general "light" awareness has been achieved among adults and pupils and farmers
- Collaboration with "No highway" committee encouraged participation activities ("discovery walks")

Not yet achieved...but forecast

- Present to local communities results of EU REACH -Culture project
- Present the achievement of Landscape prize from Ministry of Culture and the process for being included among the Register of Historical Landscape promoted by Ministry of Agriculture in a participatory event/workshop
- Building a water manager/farmers association

Conclusions

- It is still a top-down approach: it is *engagement* (institutions involve citizens in participation to save heritage) more than *participation* (citizen self-organize to save the heritage)
- ► Toward a "participatory governance" in cultural heritage (2018, working group of member States' expert of EU Commission, open method consultation working group of member states' experts OMC WG)